181+/- Acres – JACKSON COUNTY PROPERTY SUMMARY

LIST PRICE ~ \$995,000

ACREAGE: 187.11+/-

ADDRESS: 00 FM 530

COUNTY: Jackson

TERRAIN: Level and mostly wooded with

large oaks/ some open pasture land WATER: Pond & Wetland Area



PROPERTY DESCRIPTION:

Great Hunting Ranch!

The Edna Ranch is located just 5.5 miles off of HWY 59. The property is accessed by a well-maintained all -weather easement road that dead-ends into the property. Secluded and surrounded by big ranches, this property is a hunter's paradise. There is no shortage of deer, turkey, hogs and other game. The ranch is loaded with huge oak trees and has a 3.6 acre wetland area along the north boundary which provides a great opportunity for creating waterfowl habitat. Soils

consist of Inez

fine sandy loam

and Dacosta

sandy clay

loam. Located

only 1-1/2

hours from

downtown

Houston, 40

minutes from

Victoria and 15

minutes from Edna, this ranch is the perfect weekend retreat. Call Billy to schedule a showing.

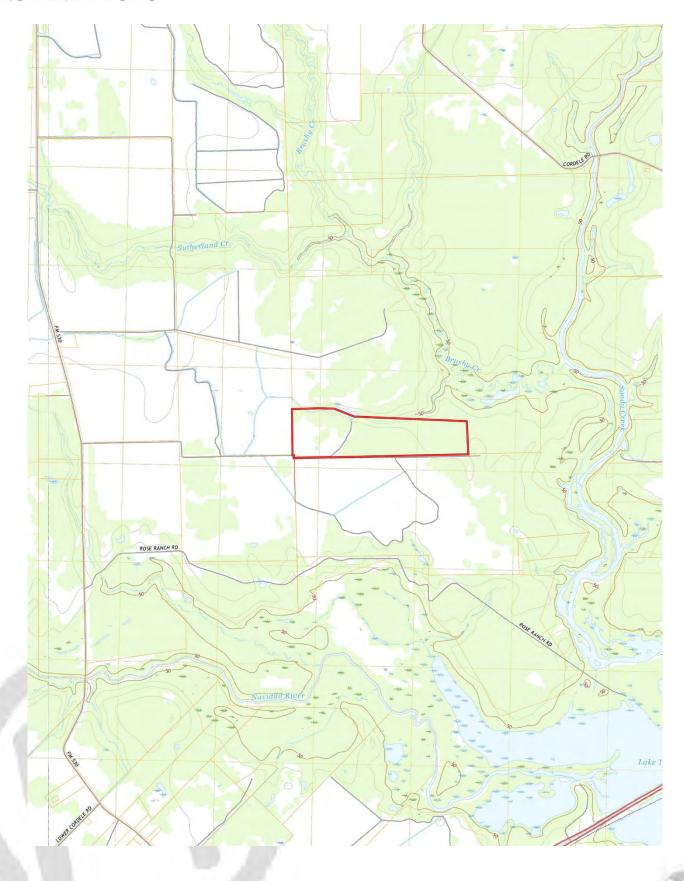




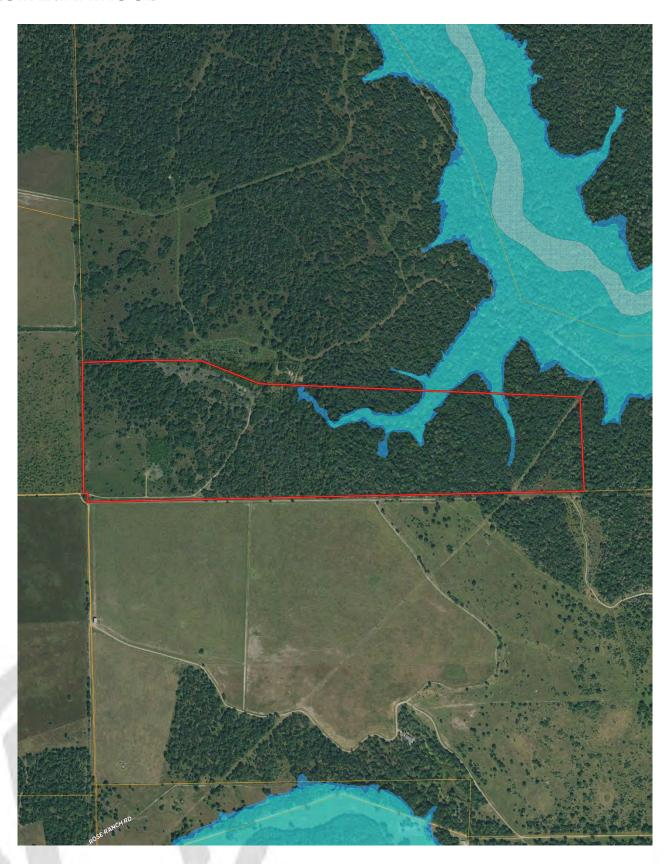
181+/- Acres – JACKSON COUNTY PROPERTY AERIAL



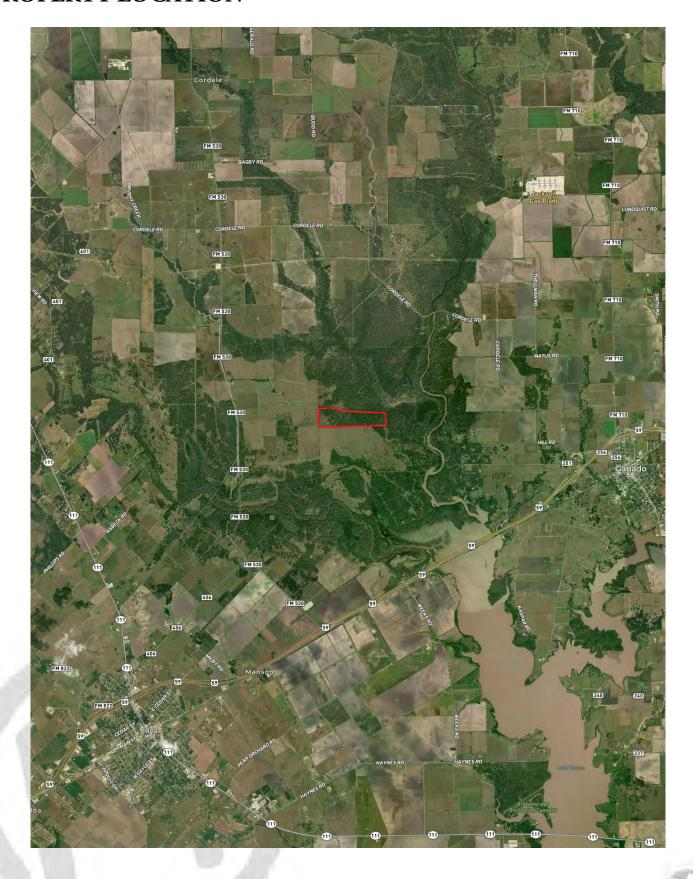
181+/- Acres – JACKSON COUNTY PROPERTY TOPO



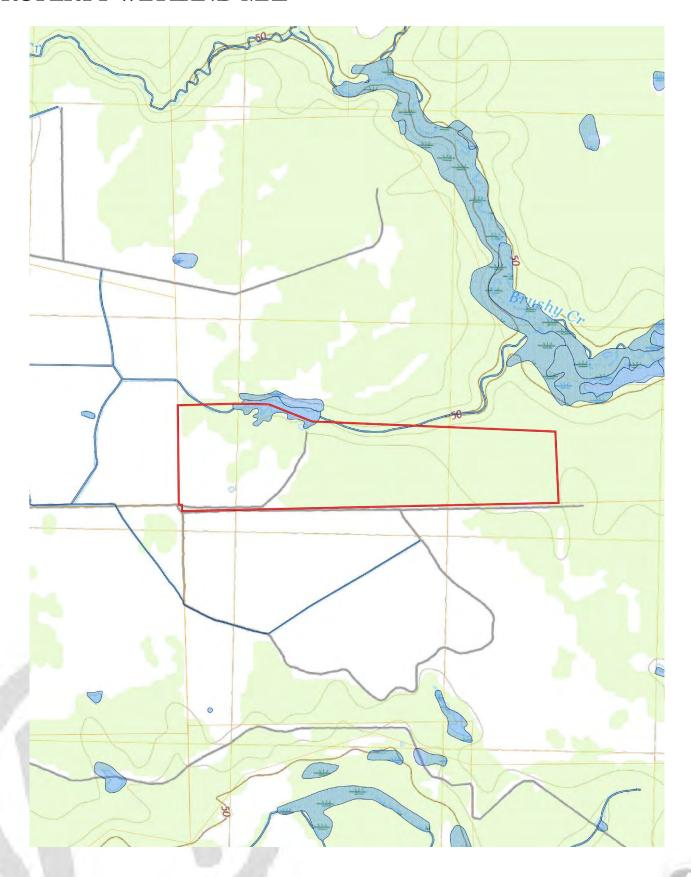
181+/- Acres – JACKSON COUNTY PROPERTY FLOOD



181+/- Acres – JACKSON COUNTY PROPERTY LOCATION



181+/- Acres – JACKSON COUNTY PROPERTY WETLAND MAP



181+/- Acres – JACKSON COUNTY PROPERTY SOILS MAP



181+/- Acres – JACKSON COUNTY PROPERTY SOILS MAP

| Boundary 181.57 ac

SOIL CODE	SOIL DESCRIPTION	ACRES	%	CPI	NCCPI	CAP
InB	Inez fine sandy loam, 0 to 2 percent slopes	139.8	77.0	0	38	3s
DaA	Dacosta sandy clay loam, 0 to 1 percent slopes	33.11	18.24	0	36	3s
MaC	Marcado sandy clay loam, 3 to 8 percent slopes	5.01	2.76	0	37	4e
W	Water	3.65	2.01	0		-
TOTALS		181.5 7(*)	100%	-	36.84	3.03

^(*) Total acres may differ in the second decimal compared to the sum of each acreage soil. This is due to a round error because we only show the acres of each soil with two decimal.

Capability Legend Increased Limitations and Hazards Decreased Adaptability and Freedom of Choice Users Land, Capability 1 2 3 4 5 6 7 8 'Wild Life' Forestry Limited Moderate Intense Limited Moderate Intense Very Intense

Grazing Cultivation

- (c) climatic limitations (e) susceptibility to erosion
- (s) soil limitations within the rooting zone (w) excess of water